
Boston Harbor Islands National Park Area



A Map of Boston Harbor



What is a Boston Harbor Islands Junior Ranger?

Park Rangers protect the natural and historic treasures of the Boston Harbor Islands National Park Area. As a Junior Ranger, you can help Park Rangers by exploring the islands, learning about their history, and helping to take care of this beautiful natural resource.

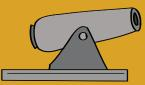
How To Become a Junior Ranger

• If you are . . .

7 or under: complete 3 or more activities 8 - 12: complete 5 or more activities 12 or above: complete 6 or more activities

- If possible, attend a park program such as a tour, hike, performance or activity
- Show your completed booklet to a park staff member, recite the Junior Ranger pledge together and receive a signature

Practice "Leave No Trace." You can protect the park by guiding visitors to stay on the trails and off historic walls, by respecting wildlife and by carrying your trash off the island. Remember to always leave what you find, so the next visitor can enjoy the same!



GEORGES ISLAND

Imagine the world as you know it turned upside-down. Your country, state, town, and even your home have split into two. During the Civil War, the the nation split as the northern and southern states fought against each other in the bloodiest war America had ever seen.

In the years leading up to the war, Boston fortified its harbor to protect its crucial trade routes and port. When it became clear that battle would never reach as far north as Boston, Fort Warren was given a new purpose: a Confederate prison. The fort's great cannons were taken from the ramparts and sent overseas, and over 2,000 soldiers and prisoners from the south and west were locked up in the makeshift prison cells of Fort Warren.

Fort Warren continued to defend Boston Harbor throughout The First World War, the Second World War, and the Spanish American War. The island was used as a training facility well into the 20th century until its designation as a National Historic Landmark in 1970.

Get OUT and MOVE!

Find these locations in and around Fort Warren and plot them on the island map!

- 1. Hospital
- 2. Observation Tower
- 3. Rodman Cannon
 - 4. Disappearing Rifles
 - 5. The "Dark Arch"
 - 6. Bakery

- 7. Powder Magazine
- 8. Sally Port
- 9. Guard House

Conduct a Ranger Interview

As you prepare for an exciting day in Boston Harbor, stop by the Visitor Center and talk to a ranger, participate in a program, or just find out • what you can do during your visit!

- What is your name?
- What does a Park Ranger do?
- Ask a question you have about Park Rangers!

If you can, find an activity to attend on the island. What program was it? What did you do?



Fort Warren was built to keep Boston safe from enemy attack. Once you find the lookout tower, climb to the top and use the information there to help you answer the questions below!

Which island is the closest?

Which direction (North, South, East or West) is Boston?


M Xalladdithink

Which direction is Boston Light?





Below are two images of the fort during the Civil War. Find these two locations on the island and see if you can tell how they have changed!



The Guardhouse


What looks the same?

What looks different?

The Parade Ground

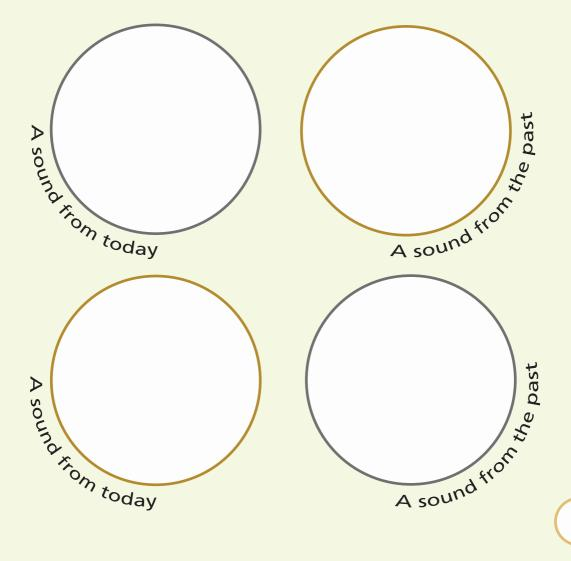
What looks the same?

What looks different?





If you were standing on this island 150 years ago, what do you think you might have heard? What can you hear as you explore the island today? Use words or pictures to describe two sounds from the island's past, and two sounds from the present day!





Take a peek inside the Visitor Center to see what people ate while living at Fort Warren.

Who had the biggest meal?


Who had the smallest meal?

Why didn't each person get the same meal?



Write a Letter


Imagine living on this island as a soldier or prisoner. Put yourself in someone else's uniform and describe what he fort is like. Are you well fed? Is the work hard? Do you miss your family?



Life at the Fort

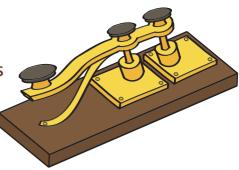
Many soldiers played games and sang songs to pass the long, tiring days at Fort Warren. During World War II, Bastion A – also known as the "Dark Arch" – was turned into a recreation hall to entertain soldiers, and included a movie screen and even a bowling alley.

Visit Bastion A and imagine what it looked like in the early 1940s. Are there a lot of soldiers there? What are they doing? Draw a cartoon below of what you think you might have seen!

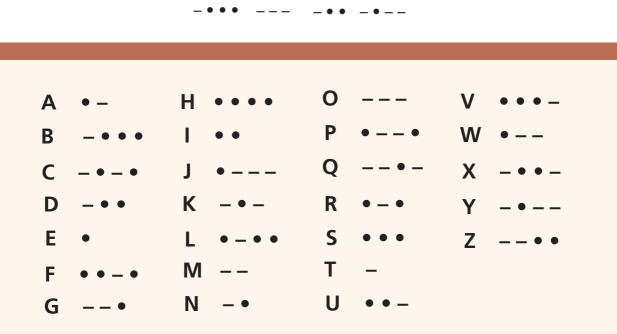


Morse (De)Code

Before there were phones, computers or electricity, messages still needed to be sent quickly. In the early 1800s, Morse Code was developed in order to send messages over telegraph wires.



What was the name of the popular Civil War song that began on Georges Island? Use the key below to crack the code!



Help the prisoner find his way out of the fort without getting caught!

Bonus Question:

Escape!

Has a prisoner ever successfully escaped from Georges Island?



As a Junior Ranger, I pledge to:

- Continue learning about the Boston Harbor Islands
- Actively explore and protect this park and other special places
 - Share what I learn with my family and friends









Bumpkin Island Button Island Calf Island Deer Island Gallops Island Georges Island Grape Island The Graves Great Brewster Island

Green Island Hangman Island Langlee Island Little Brewster Island Little Calf Island Long Island Lovells Island Middle Brewster Island Moon Island Nixes Mate Nut Island Outer Brewster Island Peddocks Island Raccoon Island Ragged Island Rainsford Island Sarah Island Shag Rocks Sheep Island Slate Island Snake Island Spectacle Island Thompson Island Webb Memorial Park Worlds End

Can't turn in this booklet in person? Make a copy of your completed booklet and send it with your name and address to:

Boston Harbor Islands Junior Ranger Program 15 State St. Suite 1100 Boston, MA 02109

Activities created by Elisabeth Colby

Designed and illustrated by Liz Cook



Union Park Press, proud supporters of the Boston Harbor Islands National Park and publishers of *Discovering the Boston Harbor Islands: A Guide to the City's Hidden Shores.*